

# Presentation to the SFMTA Board July 6, 2010

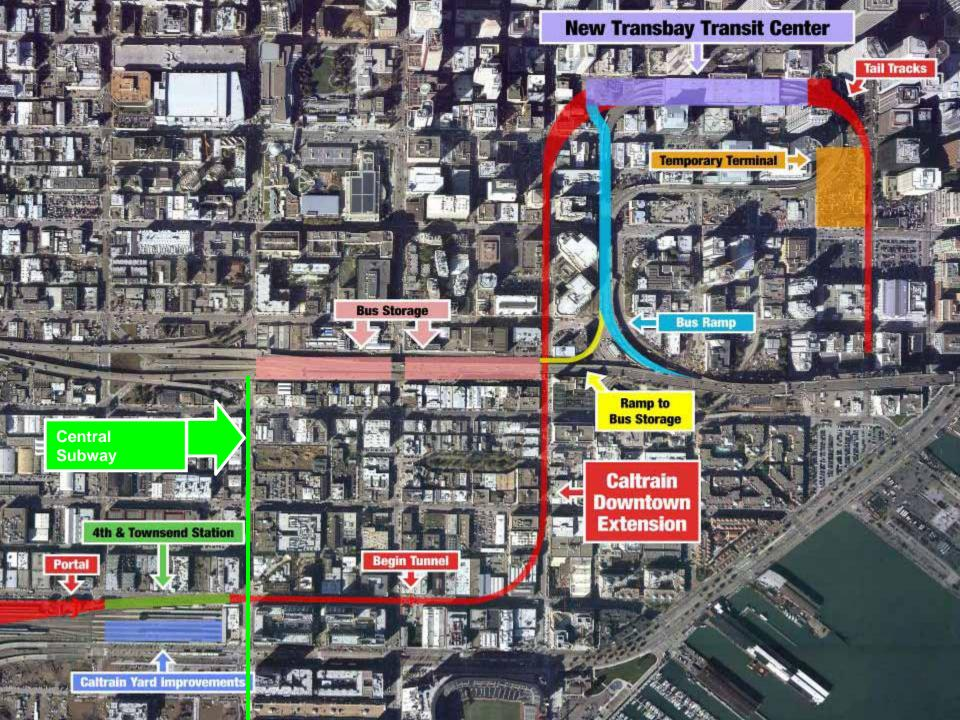
# Transbay Transit Center





### **Program Status**

- Finalizing Temporary Terminal construction
- SFMTA and other operators move to Temporary Terminal on August 7<sup>th</sup>
- Demolition of existing ramps and Terminal begin on August 14<sup>th</sup>
- Seven year schedule for construction of the new Transit Center



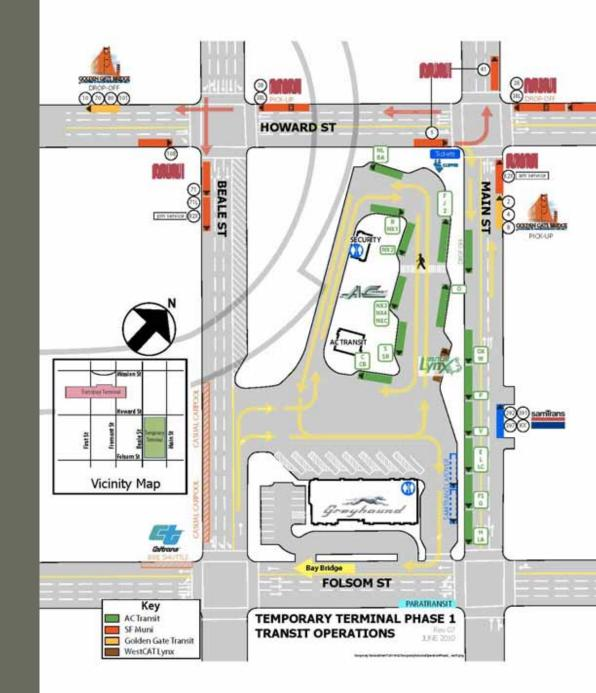
### **Temporary Terminal**





Phase 1 Temporary Terminal Operation

### August to November 2010

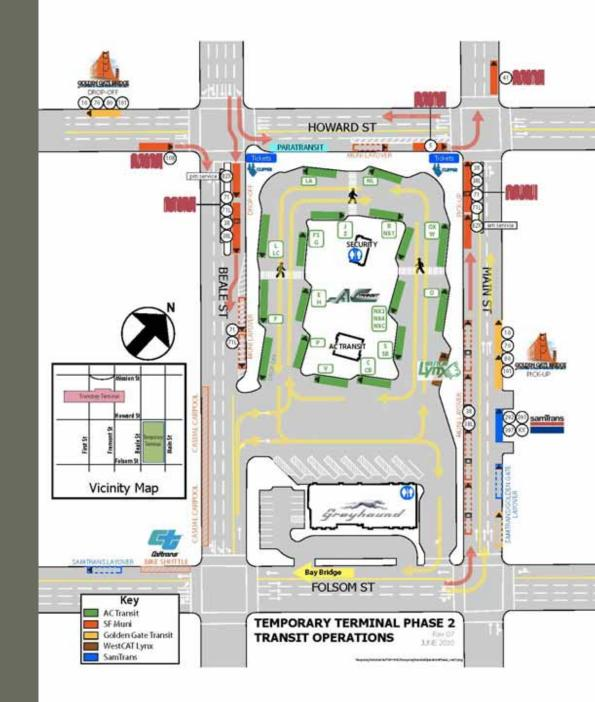


### **Temporary Terminal**





### Phase 2 Temporary Terminal Operation



### **Key Outreach Dates**

**Transbay Transit Center** 

- Install banners & re-launch website
- Handouts available at Terminal
- Launch ambassador program
- Open House at Temporary Terminal

July 1<sup>st</sup> July 7<sup>th</sup> July 20<sup>th</sup>

August 3rd


Begin Operations at Temporary Terminal
August 7<sup>th</sup>

• Transit Center Groundbreaking Event

August 11<sup>th</sup>

### **Outreach Signage**

#### **Transbay Transit Center**





Transbay Transit Center

### WE'RE MAKING THE NOVE THE NOVE to the Temporary Terminal LOCATED AT HOWARD AND MAIN STREETS







For more information, visit temporaryterminal.org



# Wayfinding Signage

#### Transbay Transit Center





#### **Transbay Transit Center**



Mission St & Fremont St



Main St & Howard St



Mission St



Transbay Temporary Terminal Main St Entrance

# Transit Center Design Update



SFMTA Board Design Presentation

6 July 2010 Pelli Clarke Pe







### **VIEWS FROM MISSION STREET**





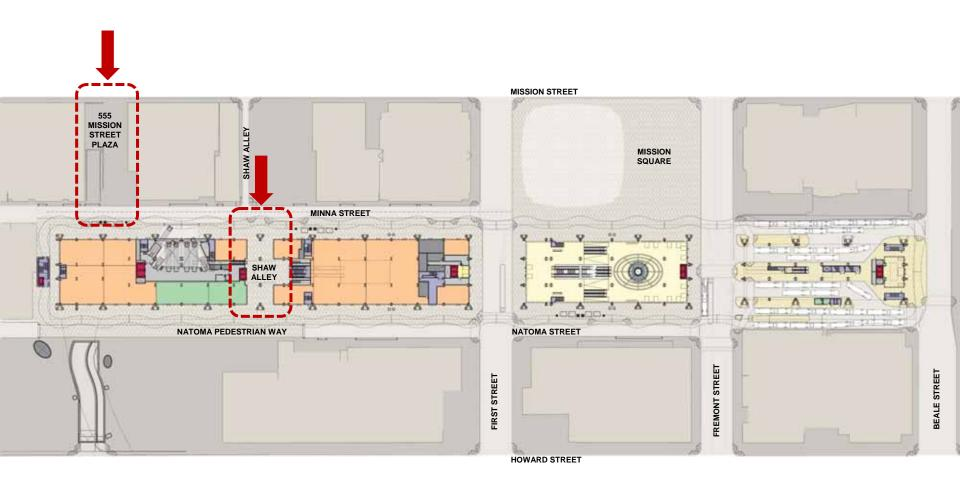


#### FREMONT STREET & MISSION SQUARE VIEW





FIRST STREET VIEW






**GROUND LEVEL PLAN** 





555 MISSION STREET PLAZA VIEW

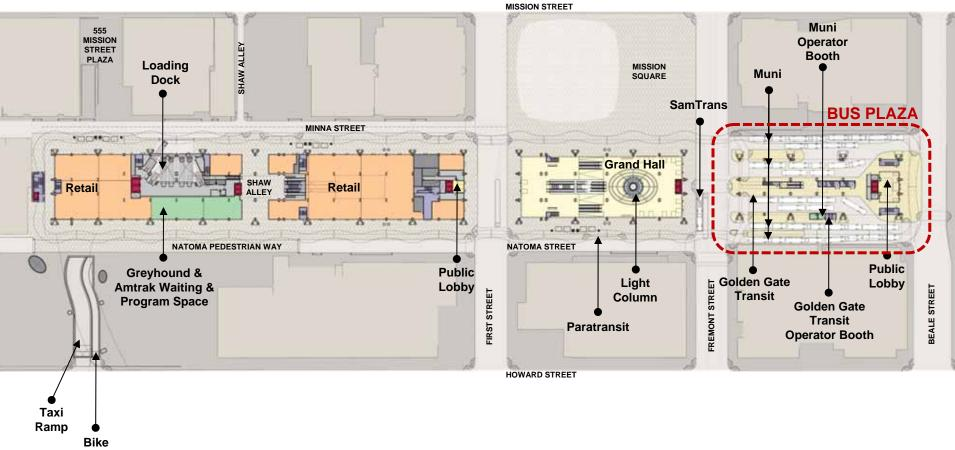




SHAW ALLEY PERSPECTIVE FROM MISSION STREET

### **BUS PLAZA**

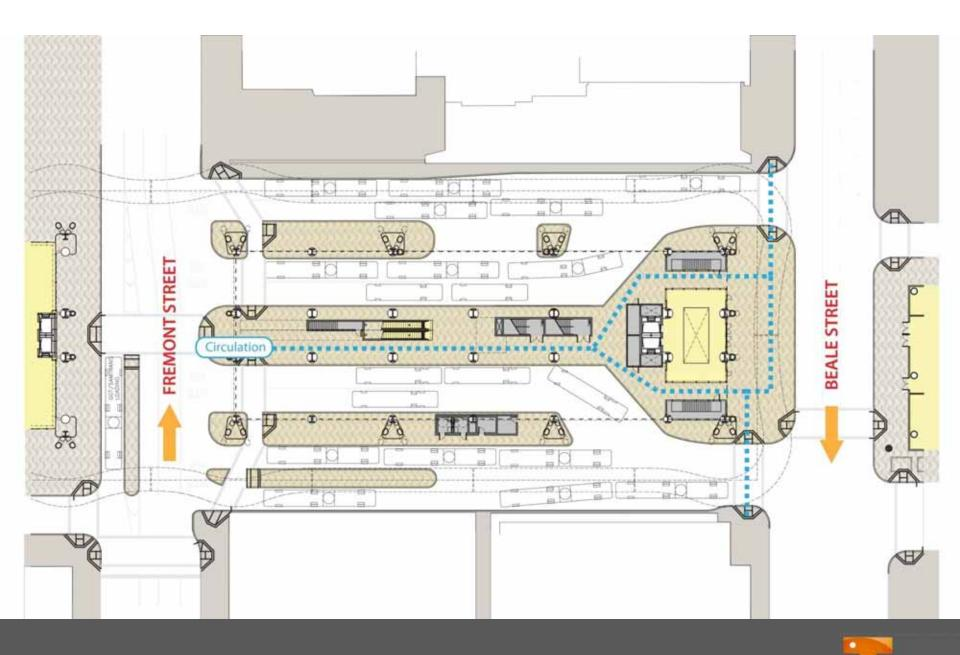




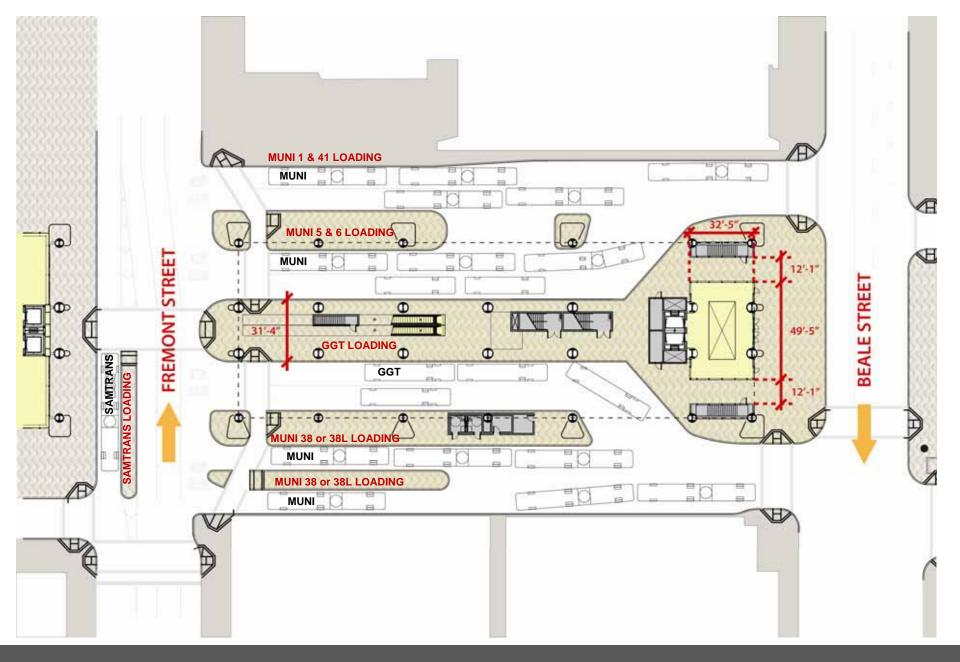
Ramp



**GROUND LEVEL PLAN** 



#### **BUS PLAZA PEDESTRIAN CIRCULATION PLAN**



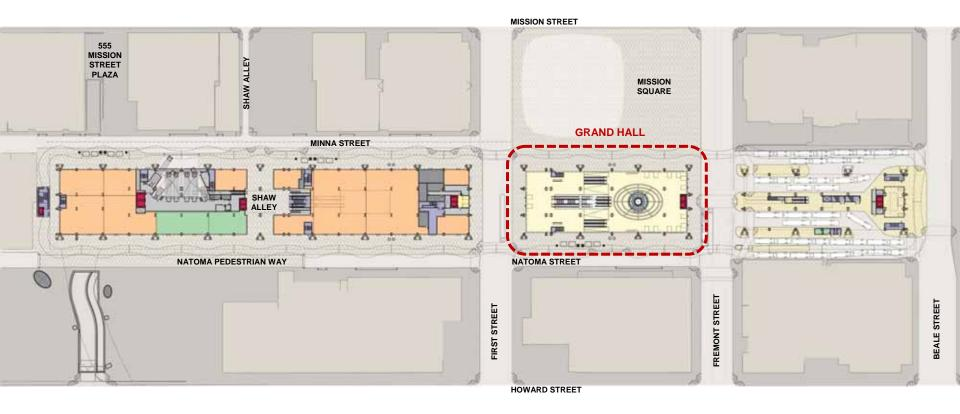


**BUS PLAZA PLAN** 



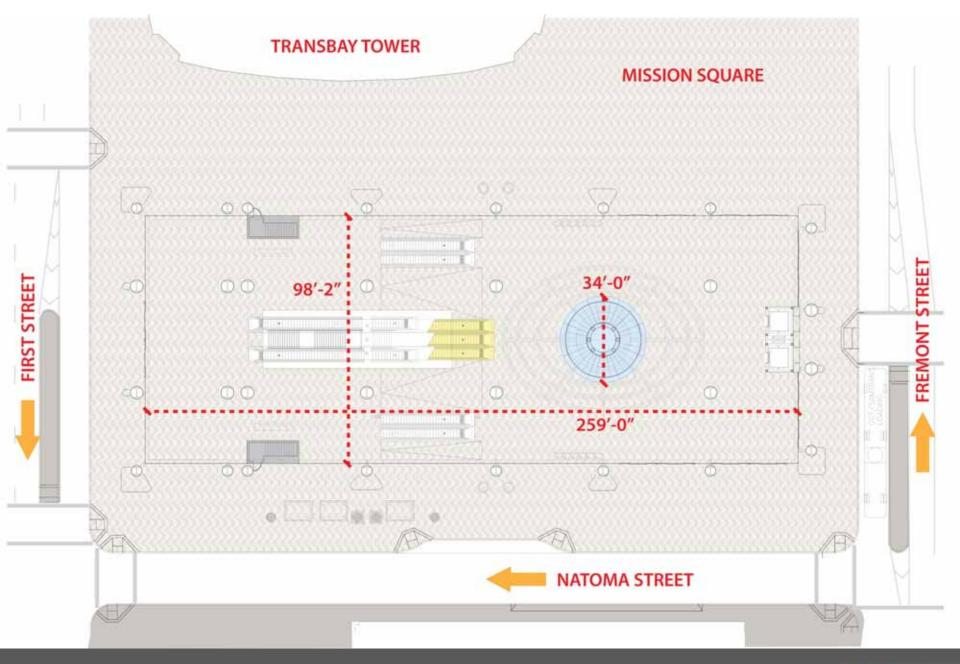
### **GRAND HALL**







**GROUND LEVEL PLAN** 





**GRAND HALL PLAN** 





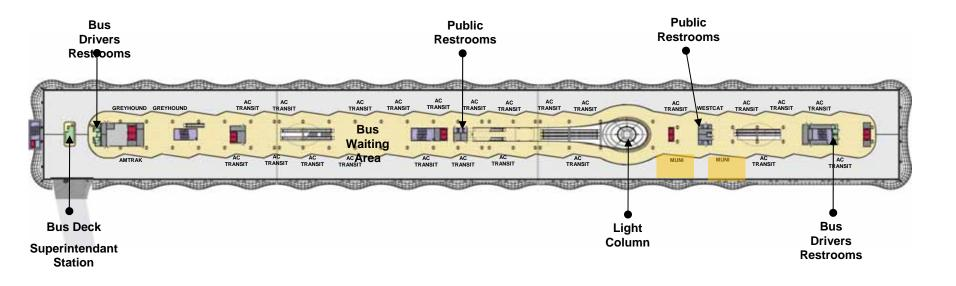
SECTION THROUGH GRAND HALL





### **BUS DECK**







**BUS DECK LEVEL PLAN** 





**BUS DECK LEVEL VIEW** 

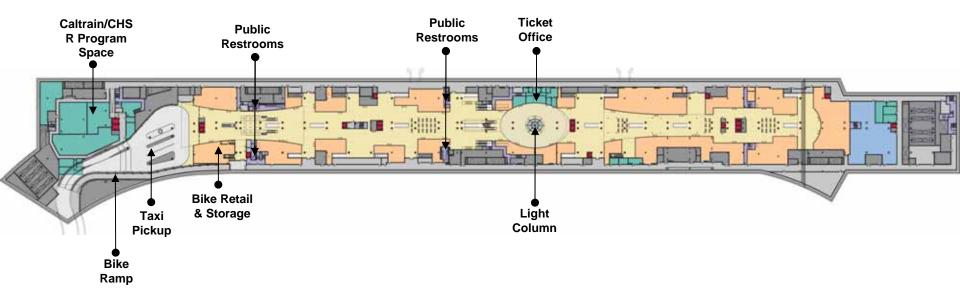


BUS DECK LEVEL VIEW



# LOWER CONCOURSE





LOWER CONCOURSE LEVEL PLAN

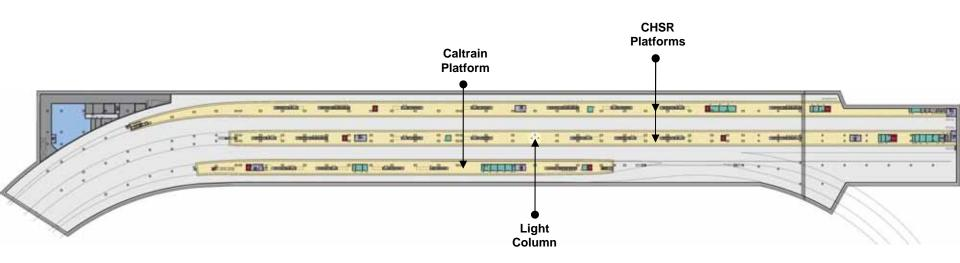




LOWER CONCOURSE LEVEL VIEW


# TRAIN PLATFORM







TRAIN PLATFORM LEVEL PLAN

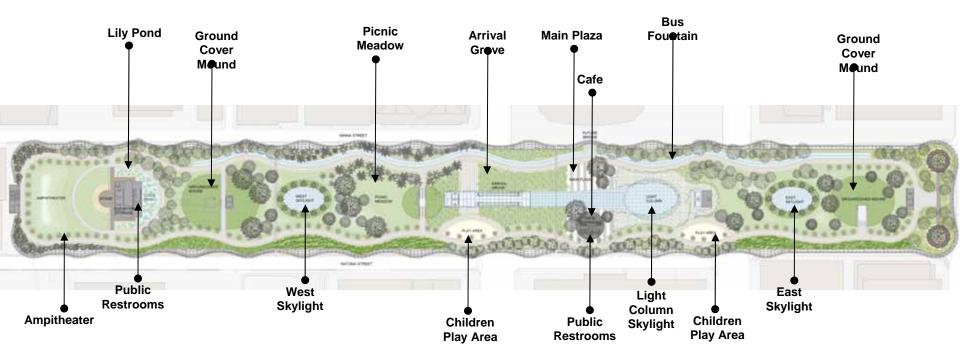




TRAIN PLATFORM LEVEL VIEW

### PARK








**ROOF PARK LEVEL PLAN** 





MAIN PLAZA VIEW





DAY AERIAL VIEW